

Planning your next adventure into the great outdoors but don't want to spend a night in a tent or invest in an RV? Kansas Wildlife and Parks has the answer. We offer more than 90 cabins for our patrons' enjoyment. Our cabins are funded by numerous sources including private donations, friends groups, and cooperative efforts among Kansas Wildlife and Parks, Kansas Wildscape Foundation, Kansas Department of Corrections, and Greenbush-SE Kansas Education Service Center.

Check out the cabins in the pages following. You'll be surprised at the number and opportunities that Kansas state parks, state fishing lakes and wildlife areas have to offer. Start planning your next adventure. A phone call to the offices or a look online at **RESERVE.KSOUTDOORS.COM** will get the fun started.














The cabins range in style and design from simple SLEEPER CABINS with only minimum amenities to DELUXE CABINS featuring multiple services, including heating and air conditioning. Most deluxe cabins also have full kitchens with dishes and pots and pans and even a coffee maker so that getting away doesn't have to be too rustic. We do NOT offer blankets, linens, televisions, radios, telephones or internet hookups in our cabins. Smoking and pets are not allowed inside the cabins. Current cabin rates and additional information are available on the websites, KDWP.STATE.KS.US and RESERVE.KSOUTDOORS.COM. State park vehicle permits are required in Kansas state parks but are not required at Kansas state fishing lakes or wildlife areas (public lands).



CABIN LOCATION	CABIN TYPE NUMBER AVAILABLE	
STATE PARKS	Sleeper	Deluxe
Cedar Bluff	2	3
Cheney	7	
Clinton		2
Crawford		4
Cross Timbers		3
Eisenhower	3	4
El Dorado	5	5
Fall River		2
Glen Elder		2
Kanopolis		6
Lovewell	6	4
Milford		10
Perry		4
Pomona		2
Prairie Dog	2	2
Scott		2
Tuttle Creek		7
Webster		1
Wilson		4

CABIN LOCATION	CABIN TYPE NUMBER AVAILABLE	
PUBLIC LANDS	Sleeper	Deluxe
Atchison SFL		1
Kingman SFL		2
McPherson SFL		1
Mined Land WA		2
Ottawa SFL		1

Check our website for availability: reserve.ksoutdoors.com

#### Cabin Locations









#### Atchison State Fishing Lake

A DELUXE CABIN overlooks Atchison State Fishing Lake. This cabin offers one bedroom with a full-size bed and a futon. The bathroom offers a large walk-in shower. The large front room has a full kitchen with stove, refrigerator, microwave, pots and pans, dishes, silverware, and basic kitchen tools. Also included are toasters, coffee makers, and filters. You will find additional sleeping accommodations in the front room with a pull down twin-size murphy bed and a sofa. The cabin is air conditioned and heated. A picnic area outside offers a fire ring, barbecue grill, and picnic table. The large front porch will beckon you to sit a spell. Located northwest


of Atchison, you will enjoy the tranquility of the lake and great fishing opportunities. This cabin is ADAaccessible. Located northwest of Atchison, the cabin is open all year. Vehicle permits are not required at

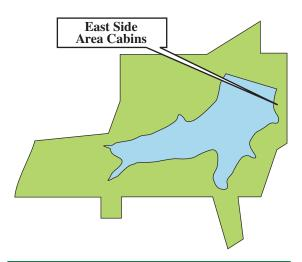
Atchison State Fishing Lake.



Kitchen with modern conveniences

**Directions:** Go 3 miles north of Atchison on Hwy 7 to 318th Rd. Turn west on 318th Rd. for 2 miles and then north on Pawnee Rd. for 3/4 mile. The cabin is between Pawnee Rd. and the lake.





#### GPS Locations of Cabins:


**East Side Area** N39° 38.024′ W95° 10.302′

Region 2 Office (785) 273-6740


E-mail:Region2@ksoutdoors.com

#### Cedar Bluff State Park

CEDAR BLUFF STATE PARK offers three deluxe and two sleeper cabins overlooking and within walking distance of the lake. The **FLYWAY** and GOBBLER'S ROOST are deluxe cabins with heating and air conditioning, a bathroom, stove, refrigerator, microwave, and two bedrooms, each with a full-sized bed and two sets of twin bunk beds. Flyway is fully ADA accessible. The JUMPIN' CATFISH is a deluxe cabin with the same amenities as Flyway and Gobbler but with one bedroom with a full-sized bed and two twin mattresses in the sleeper loft. The  $W\!$  HITETAIL RIDGE and TRAPPER'S LODGE are two-bedroom sleeper cabins. They have heating and air conditioning, refrigerator, and microwave. They are each equipped with two beds with twin bunks above and queen-sized beds below. Trapper's Lodge is fully ADA accessible. The cabins have a covered patio, grill, fire ring, frost-free hydrant, exterior electric outlets, and picnic tables. There is a modern heated shower house with restrooms nearby.



**Directions:** From I-70, Exit 135, travel south on Hwy 147 for 13 miles to the park entrance. Continue south into the park until you reach a stop sign. Turn right and go approximately 1/4 mile.



#### GPS Locations of Cabins:

Whitetail RidgeN38° 48.673′W99° 44.443′Gobbler's RoostN38° 48.678′W99° 44.264′Trapper's LodgeN38° 48.701′W99° 44.422′FlywayN38° 48.693′W99° 44.321′Jumpin' CatfishN38° 48.680′W99° 44.239′

Park Office (785) 726-3212

E-mail:CedarBluffSP@ksoutdoors.com

#### Cheney State Park

Cheney State Park, 20 miles West of Wichita, offers seven sleeper cabins within walking distance of the lake. These 12' x 24' one-room cabins have a bathroom with walk-in shower. All have air conditioning and heat. The KINGFISHER, NUTHATCH, MOCKINGBIRD, PELICAN, KESTREL, and ROADRUNNER cabins are equipped with one full-size bed and a set of bunk beds. The NIGHTHAWK cabin is partially handicapped accessible, has a full-size bed with an upper bunk and a single rollaway bed. Each cabin has a kitchenette with small sink, dorm refrigerator, toaster, and coffee maker. Relax on the screened-in porch or enjoy the patio, complete with picnic table, grill, and fire ring. The cabins are available to visitors year-round and provide an alternative camping opportunity for individuals who enjoy the facilities provided by the park but would rather not rough it.







Kingfisher Cabin

**Directions:** Drive 20 miles west of Wichita on Hwy 54/400 to Hwy 251, north 3 1/2 miles to 21st St. North, then west 2 1/2 miles to the west entrance OR from Hutchinson travel 20 miles south on Hwy 17 to NE 50th St. then East 5 1/2 miles to the west entrance.



**Mockingbird Cabin** 



#### GPS Locations of Cabins:

Kingfisher	N37° 43.385′ W97° 49.855′
Nuthatch	N37° 43.385′ W97° 49.855′
Mockingbird	N37° 43.385′ W97° 49.855′
Pelican	N37° 43.385′ W97° 49.855′
Kestrel	N37° 43.385′ W97° 49.855′
Roadrunner	N37° 43.385′ W97° 49.855′
Nighthawk	N37° 43.385′ W97° 49.855′

Park Office (316) 542-3664

E-mail:CheneySP@ksoutdoors.com

#### Clinton State Park

#### LOCATED JUST SOUTH OF LAWRENCE,

CAMP CREEK and CHICKEN CREEK cabins sit atop a high bluff in Clinton State Park overlooking Clinton Reservoir. A view of miles of rugged timbered shoreline and beautiful sunsets illuminate the western skyline, with Clinton reservoir's solitary "Pelican Island" centered in this breathtaking view.

Each cabin consists of faux log siding, a large sitting porch, and concrete parking and patio areas that create a home-felt yet rustic appeal. The spacious three-room air conditioned and heated cabins offer all the amenities necessary for a comfortable stay. Accommodations include a full service eat-in kitchen, 3/4 bath and master bedroom. With the added pulldown twin Murphy bed and fold out futon bed, the cabin comfortably sleeps six people. All you'll need to complete the experience are your linens, bed pillows, and bath towels.

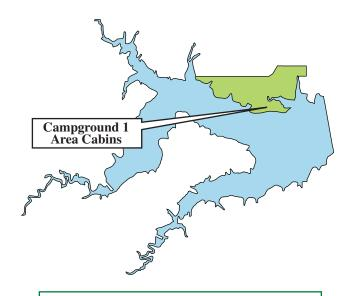


View Chicken Creek Cabin



Clinton cabin kitchen layout

**Directions:** From the state park entrance and office parking lot (west) turn right (west) onto the main park road, proceed to the third left turn, the entrance to Campground #1 (approximately 1 mile), turn left (south), proceed along the campground road following the curves (approximately <sup>1</sup>/<sub>4</sub> mile), and cabins are on your left. Cabin Host is on your right.



#### GPS Locations of Cabins:

 Camp Creek
 N38° 55.776′ W95° 21.581′

 Chicken Creek
 N38° 55.779′ W95° 21.556′

Park Office (785) 842-8562

E-mail:ClintonSP@ksoutdoors.com

#### Crawford State Park

THE NEW DELUXE CABINS overlook Crawford State Park. All of the cabins offer full kitchens complete with stove, refrigerator, microwave, pots and pans, dishware, and utensils. The cabins also offer toasters and coffee makers with filters. The cabins are air conditioned and heated and have bathrooms with showers. The SHADY REST offers three full-size beds, two twin beds, and a bunk bed. The NORTH WIND, MORNING GLORY, and THE LANDING offer one bedroom with a full-size bed and a futon. The front rooms offer a twin-size murphy bed and a sofa. All cabins offer a grill, fire ring, and a picnic table. The cabins are ADA-accessible and open year around. Vehicle permits are required for the Crawford State Park. For more information, check the website or contact the Crawford State Park office.

Shady Rest Cabin



**Directions:** The state park is located just 9 miles north of Girard on Hwy 7. Turn right on Hwy 277, for 1 mile.

From Pittsburg, travel north on Hwy 69 to the Hwy 47 stoplight then turn left and travel to the four-way stop in Girard (flashing red light) then turn right and continue to follow previous directions from Girard.

From Fort Scott, travel 14 miles southwest on Hwy 7 then turn left on Hwy 277, 1 mile.



Evening Breeze

**Point Cabins** 

Morning Glory Cabin



#### GPS Locations of Cabins:

 Shady Rest
 N37° 37.888′ W94° 48.681′

 North Wind
 N37° 38.528′ W94° 48.687′

 Morning Glory
 N37° 38.513′ W94° 48.671′

 The Landing
 N37° 38.494′ W94° 48.681′


Park Office (620) 362-3671

E-mail:CrawfordSP@ksoutdoors.com

#### **Cross Timbers State Park**

JUST WEST OF YATES CENTER, three cabins await you at Cross Timbers State Park. These deluxe cabins are air-conditioned and heated with bathrooms that include showers (no tubs.) They offer kitchens with stove tops, refrigerators, microwaves, coffee makers and filters, and include pots and pans, dishware, and utensils. All three cabins have three bedrooms and offer one full-sized bed, one set of bunk beds, futon, and two twin beds in the loft. A picnic area offers a fire ring with grill and picnic table. We furnish firewood. The cabins overlook the scenic Toronto Reservoir with one courtesy dock between two cabins just for the cabin occupants. You will find excellent fishing, great trails, and wonderful wildlife viewing opportunities in this scenic park. The WHISPERING OAK Cabin offers partial ADA-accessibility. Vehicle permits are required.

#### Sandstone Bluff Cabin



Eagle's Nest Cabin

**Directions:** From Yates Center, go 12 miles west on Hwy 54 to Hwy 105. Go south on Hwy 105 for 3 miles and turn south onto Point Rd. for 2 miles to the entrance of the park.

#### Park Office (620) 637-2213

#### E-mail:CrossTimbersSP@ksoutdoors.com

N37° 46.415′ W95° 56.464′

GPS Locations of Cabins:

Whispering Oak N37° 46.488′ W95° 56.437′


**Sandstone Bluff** N37° 46.505′ W95° 56.410′

Eagle's Nest

#### Eisenhower State Park

Melvern and

LOCATED 45 MILES SOUTH OF TOPEKA, an exciting getaway is waiting for you in the four deluxe cabins, two sleeper yurts, and one sleeper cabin that Eisenhower State Park offers. Located on the north shore of Melvern Reservoir, these cabins are perfect weekend destinations. The MELVERN, ARVONIA, ALGIERS, AND MEADE cabins are ADA-accessible. They offer one bedroom with a full-size bed and a futon. The bathrooms have large walk-in showers. The front room has a sofa and a twin size murphy bed. The kitchen is complete with stove, microwave, refrigerator, pots and pans, dishes, utensils, toaster, and a coffee maker. A large front porch awaits you along with a park-style grill, fire ring, and a picnic table. The COLT and the GAILLARD are sleeper yurts. These are round, one-room



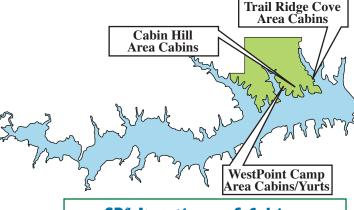
structures that offer full-size beds and a futon. The Colt is ADA-accessible, and the Gaillard also offers a futon and a full-size bed with a twin bunk. While there is no bathroom or kitchen inside, there are bathroom facilities nearby

and an outside water hydrant at the yurt. The **MAMIE** Cabin is a sleeper cabin with a full-size bed and a futon bunk bed. Bathroom facilities are nearby, and a picnic area is adjacent. This cabin is ADA-accessible. All seven of the cabins and both yurts are air conditioned and heated. Vehicle permits are required at Eisenhower State Park.





**Directions:** From Hwy 75, go west on Hwy 278 three miles. Turn south into the park. The Melvern and Argonia cabins are west of the Abilene Campground. The Mamie Cabin is north of the east boat ramp. The Colt and Gaillard cabins are in the lower loop of the WestPoint Campground.



#### GPS Locations of Cabins:

	Sign and Sig
Algiers	N38° 31.030′ W95° 45.032′
Arvonia	N38° 30.982′ W95° 44.577′
Colt	N38° 31.064′ W95° 45.005′
Gaillard	N38° 31.072′ W95° 44.994′
Mamie	N38° 31.209′ W95° 44.088′
Meade	N38° 31.044′ W95° 45.028′
Melvern	N38° 30.982′ W95° 44.577′

Park Office (785) 528-4102

E-mail:EisenhowerSP@ksoutdoors.com

#### El Dorado State Park

EL DORADO STATE PARK, east of El Dorado, provides cabin rentals as an alternative camping opportunity at El Dorado Reservoir. Cabins are available by reservation year-round. Seven cabins, located in the Bluestem Point campground, provide a view of the lake, are adjacent to the Bluestem Point swimming beach, and are located less than 1/4-mile from a boat ramp. Three cabins, located in the Walnut River campground, are within walking distance of the Walnut River and the Walnut River Swimming Beach. All cabins have their own picnic table, grill, and fire ring in grassy yards with mature shade trees and are easily accessible from paved parking areas.



The Bluestem Point cabins, **1-BUTTERCUP**, **2-**

CONEFLOWER, 3-DOGWOOD, 4-GOLDENROD, 5-LARKSPUR one-room sleeper cabins that can comfortably accommodate four people each. These 12' x 12' cabins have one full-size bed, a set of bunk beds, and a bench table with seating for four. Each cabin has electricity and air conditioning/heat, a covered porch with porch swing, and an outside water hydrant. There is a bathroom/shower building centrally located for cabin renters, use. Lighted sidewalks lead from each cabin to the bathroom/shower facility.

**CABIN 6-PRIMROSE**, located at Bluestem Point, is handicapped accessible. This  $12' \times 50'$  cabin has one bedroom, full-size bed with single bunk, sofa

Ca

Cabin 9-Wild Indigo



The feel of home with modern comforts

sleeper, and recliner.



**Directions:** To access the Walnut River cabins, travel from Main and Central in El Dorado, north on Main (Hwy 77) to 12th St., east on 12th St. for 2 miles, then north 1/4 mile on paved road along the dam, then head west at Walnut River area entrance.

Park Office (316) 321-7180

E-mail:ElDoradoSP@ksoutdoors.com

**CABIN 7-PRAIRIE WILLOW**, located at Bluestem Point, is 12′ x 50′ and has one bedroom, full-size bed with single bunk, futon sofa sleeper with single bunk, loft with two full-size mattresses and screened in porch.

**CABINS 8-BLAZING SRAR AND 9-WILD INDIGO** are located in the Walnut River Area. These 12' x 30' cabins have one bedroom, full-size bed, sofa sleeper, small loft with one full-size mattress, and screened in porch.

**CABIN 10-INDIAN PAINTBRUSH**, in the Walnut River Area, is partially handicapped accessible. This 12' x 30' cabin has one bedroom, full-size bed, sofa sleeper, and a screened in porch.




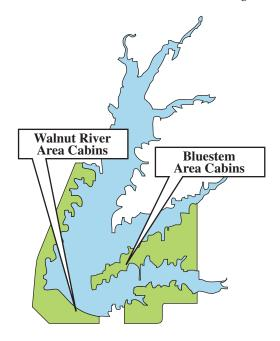
Cabin 3-Dogwood





Kitchen and loft access of cabins 7-Prairie Willow and 9-Wild Indigo





**Directions:** Access the Bluestem Point cabins by travelling 5 miles east of El Dorado on Hwy 54, then 4 miles north on Hwy 177. Turn west at Bluestem Point entrance.

#### GPS Locations of Cabins:

**Bluestem Point** N37° 51.314′ W96° 47.181′ **Walnut River** N37° 50.480′ W96° 49.454′

Park Office (316) 321-7180

E-mail:ElDoradoSP@ksoutdoors.com

#### Fall River State Park

TWO CABINS ARE LOCATED AT SCENIC FALL RIVER STATE PARK. These deluxe cabins offer one bedroom with a full size bed and a futon. The bathroom offers a large walk-in shower. The large front room has a full kitchen with stove, refrigerator, microwave, pots and pans, dishes, silverware, and basic kitchen tools. Also included are toasters, coffee makers, and filters. You will find additional sleeping accommodations in the front room with a pull down twin-size murphy bed and a sofa. The cabins are air conditioned and heated. A picnic area outside offers a fire ring with grill and picnic table. The large front porch will beckon you to sit a spell. These cabins are ADA accessible, and are open year-round. Vehicle permits are required in Fall River State Park. No tents allowed in the cabin area.

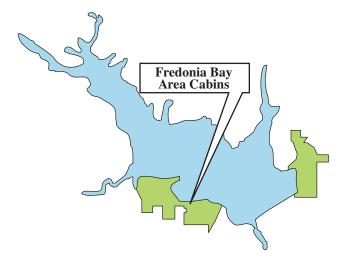


Cedar Crest Cabin



Recently placed cabins overlook the beautiful Fall River Reservoir

**Directions:** From the intersection of Hwy 400 and Z 50 Rd. Go north past Tri-Corner Bait Shop approximately 1 mile. Turn right after the permit station and go about 1/4 mile to Gobbler's Knob at the top of the hill. It's about 2 miles from Hwy 400 to the permit station on Z 50 Rd.



#### GPS Locations of Cabins:

 Cedar Crest
 N37° 39.103′ W96° 05.470′

 Heron's Cove
 N37° 39.078′ W96° 05.461′

Park Office (620) 637-2213

E-mail:FallRiverSP@ksoutdoors.com

#### Glen Elder State Park

Tahoe Cabin

GLEN ELDER STATE PARK on the north shore of Glen Elder Reservoir has two modern cabins for your enjoyment. The **LEOTIE** and **TAHOE** cabins will appeal to those who want the experience of the great outdoors but also enjoy modern conveniences with heating and air conditioning. The cabins have one bedroom with a full-size bed and couch, a bathroom with shower, and an open front room/kitchen with a futon and Murphy bed, table, and four chairs. The kitchen is complete with stove, refrigerator, microwave, toaster, pots and pans, dishware, and coffee pot with filters. Enjoy the outdoors on the covered porch or on the patio with picnic table with grill. Both are fully ADA accessible and are open year-round.





**Directions:** At the intersection of Hwy 24 and Hwy 128, travel south into Glen Elder State Park. Continue to the stop sign past the self-pay station and turn right. Travel this main park road past the fish cleaning station and visitors center and take the first rock road.



#### GPS Locations of Cabins:

 Tahoe
 N39° 30.470′ W98° 19.366′

 Leotie
 N39° 30.470′ W98° 19.366′

Park Office (785) 545-3345

E-mail:GlenElderSP@ksoutdoors.com

Waconda Area Cabins

#### Kanopolis State Park

KANOPOLIS STATE PARK, the first Kansas state park, is located in eastern Ellsworth County 35 miles southwest of Salina. Six deluxe cabins the ARAPAHO, CHEYENNE, BILL DOOLIN, BAT MASTERSON, BUF-FALO BILL, and WYATT EARP, are available to visitors year-round. The cabins are in the Little Bluestem campground of the Langley Point area on the south side of the lake. Five of the six 16' x 28' cabins are handicapped accessible. Each has air conditioning/heat, one bathroom and one bedroom with a full-size bed. In the living area there is a futon and a single murphy bed. The kitchens each have a stove, refrigerator, microwave, coffee maker and filters, toaster, dishes, utensils, and pots

and pans. Outside, visitors can enjoy viewing the lake while sitting on a covered porch. They each have their own patio with a grill, picnic table, and fire ring. Other outside amenities include a dog pen and kennel.





Simple but functional sleeping area

**Langley Point** Area Čabins

Rustic feel to a modern setting

**Directions:** From the junction of Hwy 4 and 141, go 3 miles north to south end of the dam, then west at Langley Point Rd. South Shore State Park sign. Follow blacktop road past the gatehouse and turn right at sign that says "Marina." Take the first left into the Little Bluestem cabin area.

#### GPS Locations of Cabins:

Cabin Area

N38° 60.603′ W97° 97.461′

Park Office (785) 546-2565

E-mail:KanopolisSP@ksoutdoors.com

#### Kingman State Fishing Lake

KINGMAN STATE FISHING LAKE, 7 miles west of Kingman on U.S. Highway 54, added two modern fee cabins overlooking the lake in 2010. The area charges no entry fees, and the cabins are available year-round, accommodating as many as six overnight guests. The area around the lake provides hiking, wildlife viewing, primitive camping year-round, and a newly-refurbished group shelter for family gatherings.

The lake's main attraction is fishing, and hunting is available on the adjacent 4,622-acre Byron Walker Wildlife Area, through which the Ninnescah River flows.

The NINNESCAH and SAND PLUMB cabins are air conditioned and heated and sleep six comfortably on one queen, one single futon, one double futon, and one single Murphy beds. Users must provide their own bedding, pillows, towels, and toiletries. A hot shower, complete kitchen, refrigerator, stovetop, and microwave are included, along with an outdoor patio and picnic table. A fire ring is available for evening campfires. Other amenities include kitchen utensils, dishes, pots, pans, and coffee pot.

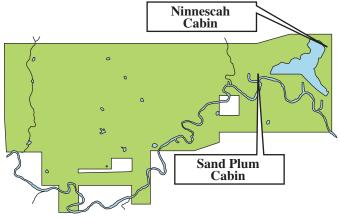


One of our newest cabins, Sand Plum



View of easily accessible Kingman State Fishing Lake

**Directions:** 42 miles W of Wichita on Hwy 54 or 26 miles E of Pratt turn north on State Lake Road for 3/4 mile. Adresses are 720 and 750 State Lake Rd., Kingman, Kansas.



#### GPS Locations of Cabins:

 Ninnescah
 N37° 39.406′ W98° 15.309′

 Sand Plum
 N37° 39.397′ W98° 15.315′

Region 4 Office (316) 683-8069

E-mail:Region4@ksoutdoors.com

#### Lovewell State Park

LOVEWELL STATE PARK has six sleeper cabins available to rent year-round. The FRONTIER, PIO-NEER, SOUTHWINDS EAST, and SOUTHWINDS WEST cabins have two full-sized beds and four twinsized beds each. The PINE RIDGE, and SUNRISE cabins have two bedrooms with two full-sized beds and six twin-sized beds. They have heating and airconditioning but do not have restrooms. Restroom and shower facilities are within walking distance, and portable toilets are provided in the off-season. The cabins are ADA accessible. Frontier, Pioneer, and Pine Ridge have a concrete deck area with a water hydrant, charcoal BBQ grill, fire ring, and picnic table. The Sunrise, Southwinds East, and Southwinds West have covered porches with water hydrant, charcoal BBQ grill, fire ring, and picnic table. The cabins are open year-round and make great places to get away from it all. The cabins are all close by the lake or within walking distance. Four deluxe cabins are scheduled for completion by spring of 2011. Check website for availability.

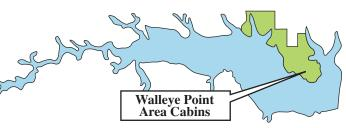


Pine Ridge Cabin

**Directions:** From Mankato, travel 4 miles east on Hwy 36, turn left on Hwy 14 for 9 miles, then right for 4 miles on North Shore Rd., then right for 1/2 mile to park entrance.



Rustic cabin furnishings with modern conveniences.



#### GPS Locations of Cabins:

Frontier	N39° 53.799′	W98° 2.403′
Pioneer	N39° 53.741′	W98° 2.533′
Pine Ridge	N39° 53.684′	W98° 2.266′
Sunrise	N39° 53.788′	W98° 2.139′
<b>Southwinds East</b>	N39° 53.743′	W98° 2.629′
<b>Southwinds West</b>	N39° 53.743′	W98° 2.629′
Deluxe Cabin 1	N39° 53.807′	W98° 2.675′
Deluxe Cabin 2	N39° 53.807′	W98° 2.675′
Deluxe Cabin 3	N39° 53.807′	W98° 2.675′
Deluxe Cabin 4	N39° 53.807′	W98° 2.675′

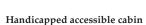
Park Office (785) 753-4971

E-mail:LovewellSP@ksoutdoors.com

#### McPherson State Fishing Lake

#### McPherson State Fishing

LAKE adjoins the Maxwell Wildlife Refuge, which offers viewing of bison and elk in a native prairie setting. The 46-acre lake is surrounded by 260 acres of campground and public use area. The lake is characterized by a steep rocky shoreline towards the dam and shallow mud flats on the upper end. A boat launch facility is located on the west side of the lake. Boating on the lake is for fishing only. Primitive camping is also permitted and fire rings/grills, picnic tables, and pit toilets are available. For visitors who prefer not to rough it,



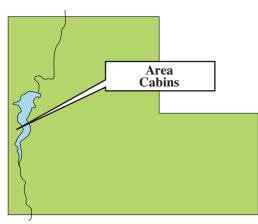


McPherson State Fishing Lake offers a 16′ x 27′ deluxe cabin with air conditioning/heat, open to visitors year-round. This cabin is handicapped-accessible. It has one full bathroom, one bedroom with a full size bed, and a futon. In the living area, there is a sofa and a single murphy bed. There is a kitchen complete with stove, refrigerator, microwave, coffee maker and filters, toaster, dishes, utensils, and pots and pans. Outside amenities include a covered porch, picnic table, and fire ring. It is a short walk to the water's edge and a hiking trail that starts just south of the cabin. Vehicles are permitted on maintained roads and in designated parking areas. Vehicle permits are **not** required at McPherson State Fishing Lake.



Spacious and functional kitchen area

**Directions:** Drive 6 miles north of Canton on Co. Rd. 304 or 27th Ave., then 3 miles west on Pueblo Rd.



GPS Locations of Cabins:

**Cabin** N38° 28.501′ W97° 28.314′

Region 4 Office (316) 683-8069

E-mail:Region4@ksoutdoors.com

#### Milford State Park

MILFORD STATE PARK offers ten modern cabins. BIG OAK, HONEY LOCUST, RED CEDAR, MUS-TANG, PINTO, PALOMINO, APPALOOSA, and MOR-GAN offer a bathroom with showers, a kitchenette with small refrigerator, cooktop stove, microwave and table with four chairs. Kitchen items provided include basic pots and pans, coffeemaker and filters, toaster, dishes, and silverware to serve four. BIG OAK and HONEY LO-CUST have a set of bunk beds with a futon and will sleep four adults. RED CEDAR is ADA accessible and has a full size bed. It will sleep two adults.

Crabapple Cottage and Sumac Suites offer a bathroom with showers, a kitchen with stove, full size refrigerator, microwave and table with chairs. Kitchen items provided include basic pots and pans, coffeemaker and filters, toaster, dishes, and silverware to serve six. The bedroom has a full size bed with a futon. The living room has a fold down twin size Murphy bed and a couch. They can sleep up to six.

Outside of the cabins offer a concrete shelter with a picnic table, barbeque grill and fire-ring.



Crabapple Cottage

Directions: From I-70 and Hwy 77, go 4 1/2 miles north, then west on Hwy 57 across the Milford Reservoir dam. Take the second left past the dam into the state park. Go by gatehouse and take the first left. Once on the road, take the second left.



**Honey Locust Cabin** 



#### GPS Locations of Cabins:

Big Oak, Red Cedar,

**Honey Locust** N39° 5.837′ W96° 54.116′ **Sumac, Crabapple** N39° 5.947′ W96° 54.113′

Mustang, Pinto, Palomino,

**Appaloosa, Morgan** N39° 5.585′ W96° 54.608′

Park Office (785) 238-3014

E-mail: Milford SP@ksoutdoors.com

#### Mined Land Wildlife Area

TWO DELUXE CABINS overlook the trout lake at Mined Land Wildlife Area. COAL RIDGE and MINE 19 cabins offer one bedroom with a full-size bed and a futon. A bathroom offers a large walk-in shower. A large front room has a full kitchen with stove, refrigerator, microwave, pots and pans, dishes, silverware, and basic kitchen tools. Also included are a toaster, coffee maker, and filters. You will find additional sleeping accommodations in the front room with a twin-size murphy bed and a sofa. Each cabin is air conditioned and

heated. A picnic area outside offers a fire ring, barbecue grill, and picnic table. A large front porch will beckon you to sit a spell. Located southeast of Parsons, the area offers tranquility of the lake and great year-round trout fishing opportunities. These cabins are ADA accessible and are open all year. Vehicle permits are **not** required for the Mined Lands Wildlife Area.



Compact but efficient living area

Both cabins are located in Unit 30 View of trout lake from cabin porch Unit 30 Cabin Area

**Directions:** From Parsons, travel 13 miles east on Hwy 400, then 8 miles south on NW 100th St.(gravel) then 1/2 mile west on Lawton Rd.

Region 5 Office (620) 431-0380

GPS Locations of Cabins:

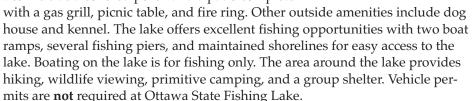
Coal RidgeN37° 13.303′ W95° 01.377′Mine 19N37° 13.303′ W95° 01.377′

E-mail:Region5@ksoutdoors.com

#### Ottawa State Fishing Lake

OTTAWA STATE FISHING LAKE AND WILDLIFE AREA, north of Salina, offers one

cabin that will accommodate up to six guests. Whether a spring fishing destination, a fall hunting adventure, or a summer family reunion, this deluxe cabin is open year round. The 111-acre lake is a short walk and the 560-acre wildlife area provides hunting and wildlife viewing opportunities. The cabin is partially handicapped-accessible, has air conditioning/heat, and is available year-round. It has one full bathroom and one bedroom with a queen-size bed. In the living area, there is a futon and a single murphy bed and set of bunk beds. The kitchen has a stove, refrigerator, microwave, coffee maker and filters, toaster, and is stocked with dishes, utensils, and pots and pans. Outside amenities include a covered porch and a patio complete





Uncle Mike's Cabin





Well-equipped, modern kitchen

**Directions:** From the junction of Hwy 81 and Hwy 106, drive 6 miles east. Enter at gate with the sign "Uncle Mike's Cabin."

#### GPS Locations of Cabins:

**Uncle Mike's** N39° 6.290′ W97° 34.280′

Region 1 Office (785) 628-8614

E-mail:Region1@ksoutdoors.com

#### Perry State Park

#### JUST A SHORT DRIVE NORTH OF

**TOPEKA** and Lawrence, four deluxe cabins await you at Perry State Park. These cabins each offer one bedroom with a full-size bed. The **APACHE** Cabin, 12' x 28', has a full-size sofa bed in the front room and a bathroom with a shower. This cabin is ADA-accessible. The STONEFIELD, COTTONWOOD, and **HAZELWOOD** cabins, 12' x 28', each have a full-size sofa bed in the front room and a nice loft with windows. These cabins offer a bathroom with a tub and shower. All four cabins offer kitchens with stove, refrigerator, microwave, pots and pans, dish service, utensils, and coffee maker with filters. The cabins are air conditioned and heated and are available only from April through



Apache and Cottonwood cabins



Stonefield Cabin



#### Home away from home atmosphere

at Perry State Park.

October. Vehicle permits are required



**Directions:** From the junction of Hwy 24 and Hwy 237, turn north and go 4 miles, then turn east at the park entrance. Follow the road and take the fourth turn north at Catfish Alley Campground. Curve around the road to the east, and the cabins are on the south side of the road.

#### GPS Locations of Cabins:

ApacheN39° 08.393′W95° 28.708′StonefieldN39° 08.330′W95° 28.794′CottonwoodN39° 08.383′W95° 28.719′HazelwoodN39° 15.260′W95° 28.797′

Park Office (785) 246-3449

E-mail:PerrySP@ksoutdoors.com

#### Pomona State Park

#### **IMAGINE RELAXING IN A DELUXE CABIN**

with a view of Pomona Reservoir. Two cabins are conveniently located in the Waucondah Area. Each cabin offers one bedroom with a full-size bed and a futon. In the front room a sofa and a murphy-style twin bed. The bathroom has a large shower. The open kitchen comes with a stove, refrigerator, microwave, pots and pans, dishes, silverware, and basic kitchen tools. Also included are toasters, coffee makers, and filters. The cabins are air conditioned and heated. A picnic area outside offers a fire ring, park style grill, and picnic table. The large front porch beckons you

to sit a spell. Located south of Topeka, these cabins are the perfect getaway for the week or the weekend. The cabins are ADA-accessible. Vehicle permits are required for the Pomona State Park.



Waucondah Area Cabins

View of Lakota Cabin

24

**Directions:** From the intersection of Hwy 268 and Hwy 368 travel north on Hwy 368 for 1 mile to the park entrance. Continue into the park and take the 3rd left turn (west). Then take the 1st right turn (north) to the Waucondah Shower Building. The cabins are located directly north of the Waucondah Shower Building.

#### GPS Locations of Cabins:

 Lakota
 N38° 39.609′ W95° 35.806′

 Tonkawa
 N38° 39.614′ W96° 35.777′

Park Office (785) 828-4933

E-mail:PomonaSP@ksoutdoors.com

#### Prairie Dog State Park

PRAIRIE DOG STATE PARK has two sleeper cabins located on the north side of Keith Sebelius Reservoir. COTTONWOOD has a full-sized bed with a bunk above it and three sets of twin bunk beds. CEDAR CREST has full-sized bed with three sets of twin bunk beds. They do not have bathrooms but, in season, a shower house is available approximately 100 feet from the cabin. A vault toilet, approximately 400 feet from the cabins, is available off-seson. The cabins are equipped with heating and air conditioning, refrigerator, and microwave. The cabins are ADA accessible and feature covered porches with picnic table, exterior electricity and water hydrant. The cabins are also within walking distance of the lake. Prairie Dog and Eagle View are two deluxe cabins. Check the website for availability of these new cabins.

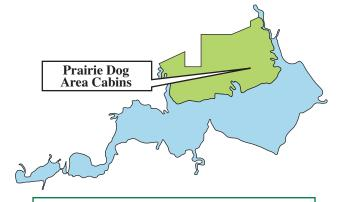


Cottonwood Cabin

**Directions:** From Norton, go 4 miles west on Hwy 36, turn left and travel for 1 mile on Hwy 261 to park entrance. From the park entrance, take the first left into the Prairie Dog Campground, turn right and travel approximately 1/4 mile. Cedar Crest will be the first cabin on your right, then the Cottonwood.



Rustic interior of the Cottonwood cabin



#### GPS Locations of Cabins:

N39° 48.278′ W99° 56.691′
N39° 48.245′ W99° 56.681′
N39° 48.395′ W99° 56.652′
N39° 48.395′ W99° 56.652′

Park Office (785) 877-2953

E-mail:PrairieDogSP@ksoutdoors.com

#### Scott State Park

SCOTT STATE PARK has two new modern cabin. The deluxe cabins have heating and air conditioning; bathrooms with showers; and kitchens with stove, refrigerator, and microwave. They are stocked with dishware, utensils, pots and pans, toaster, coffee maker, and filters. The cabins each have one bedroom with a full-sized bed, a Murphy bed, and a futon. The cabins are fully ADA compliant. Each cabin has a covered porch and additional concrete patio with a charcoal grill, fire pit, picnic table, and patio table with chairs. A covered dog kennel may be provided. Vehicle permits are required. The cabin site overlooks the lake and is located near the El Cuartelejo Ruins, Steele Monument, and Steele Home Museum.



Cabins offer all the comforts of home.

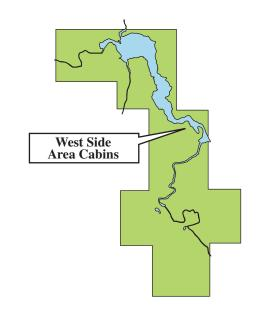
**Directions:** The cabin area can be accessed from the south by travelling north of Scott City 10 miles on Hwy 83 to the junction of Hwy 95. Turn left and go 3 miles to the park entrance and turn left. Go 1 mile north to the cabin sites.

The park area can also be accessed from the north by taking the I-70 south exit at Oakley and travelling 34 miles on Hwy 83 to Hwy 95, then turn right and drive 4 miles to the south entrance of the park.



View from cabin front porch.





#### GPS Locations of Cabins:

NavajoN38° 40.736′ W100° 55.036′TaosN38° 40.742′ W100° 55.017′

Park Office (620) 872-2061

E-mail:ScottSP@ksoutdoors.com

#### Tuttle Creek State Park

TUTTLE CREEK STATE PARK offers 9 deluxe cabins. Seven located in the River Pond Area and two, POTTAWATOMIE and RILEY, in the Cedar Ridge Area. Each cabin offers one bedroom with a full-size bed, bathroom, heat and air conditioning, and kitchen facilities complete with dishes, pots and pans, utensils, toaster, coffee maker and filters, refrigerator, microwave, table with chairs, and a stove or stove top. The River Pond cabins also offer a covered picnic area adjacent to the cabin with a fire ring, picnic table, and park-style grill. Only five minutes north of Manhattan, the

cabins are the perfect getaway for the week or weekend. Vehicle per-

**CHEYENNE** Cabin is 12′ x 28′ and offers a futon and a set of bunk beds in the front room. There is a small loft with limited

headroom, and the bathroom offers a tub with a shower.

**PAWNEE** Cabin is 12′ x 28′ and has a futon in the front room. The bathroom has a large walk-in shower, and the kitchen has a stove top range, no oven.


mits are required at Tuttle Creek State Park.

KANZA and OSAGE cabins are 12' x 28'. Each has a futon in the front room and a nice loft with windows. These cabins have a bathroom with a tub and shower.

**KIOWA**, **SIOUX**, **CHEROKEE**, **POTTAWATOMIE** and **RILEY** are 16' x 34' cabins and are ADA-accessible. Each offers a futon in the bedroom as well as a full-size bed. The bathrooms have large walkin showers. The front room has a sofa and a twin Murphy

bed. Thesy have large covered porches.

**Directions:** River Pond Area – From the junction of Hwy 24 and Hwy 13, drive east on Hwy 13 across the dam, then turn south on River Pond Rd., travel past office and gatehouse. Turn right and you will see the cabins. Camphosts are located just past the gatehouse. Cedar Ridge Area – Take Hwy 13 east across the dam to Spillway Marina Rd. then north approximately 2 miles to Taylors View Rd. Turn left. Cabins are 1/2 mile ahead.



1

Nice kitchen workspaces

River Pond Area Cabins

#### GPS Locations of Cabins:

Cheyenne	N39° 15.260′ W96° 35.171′
Pawnee	N39° 15.270′ W96° 35.090′
Kanza/Osage	N39° 15.290′ W96° 35.141′
Kiowa/Sioux/	
Cherokee	N39° 15.302′ W96° 35.005′
Pottawatomie/	
Riley	N39° 16.727′ W96° 35.414′

Park Office (785) 539-7941

E-mail:TuttleCreekSP@ksoutdoors.com

Loft Access

Cedar Ridge

Area Cabins

#### Webster State Park

#### LAKEVIEW CABIN AT WEBSTER STATE

PARK has a great view of the lake and is within easy walking distance. If you want to enjoy a stay at the lake, year-round, without the inconvenience of sleeping in a tent, consider staying in LAKEVIEW Cabin for a weekend. It is a two-bedroom cabin with a queen-size bed and two sets of twin bunk beds. It has heating and air conditioning, bathroom, range-top stove, refrigerator, microwave, pots, pans, some utensils, toaster, and coffee pot. You'll need to bring your own bedding, dishes, and coffee filters. Enjoy the view from the covered porch or relax on the patio out back with picnic table and fire ring.

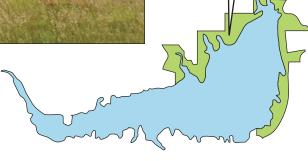


Small Kitchenette of Lakeview Cabin



**Directions:** From the junction of Hwy 183 and Hwy 24 in Stockton, travel west on Hwy 24 for 9 miles to the park entrance sign on 10 Rd. At the park entrance sign, turn left and travel 3/4 mile past the park office. The cabin will be on the north side of the road.

From the junction of Hwy 283 and Hwy 24 in Hill City, travel east on Hwy 24 for 23 miles to the park entrance sign on 10 Rd. At the park entrance sign, turn left and travel 3/4 mile past the park office. The cabin will be on the north side of the road.



#### GPS Locations of Cabins:

Lakeview

N39° 24.601′ W99° 26.676′

Oldtown Area Cabins

Park Office (785) 425-6775

E-mail: Webster SP@ksoutdoors.com

#### Wilson State Park

WILSON STATE PARK, east of Russell, has four deluxe, 15' x 32' cabins within walking distance of the lake. Cabins are available to visitors year-round. Two cabins are located in the Foxtail Campground of the Hell Creek Area, and two are located in the Elm Campground of the Otoe Area. All cabins have air conditioning/heat and a bathroom. Outside amenities include an access porch, grill, picnic table, fire ring, water hydrant, and electrical outlet. Vehicle permits are required at Wilson State Park. For more information, check the website or contact the park office.

In the Hell Creek Area FOXTAIL CABIN # 1 and FOXTAIL CABIN # 2 each provide 1 bedroom with 1 full size bed, 1 futon with an upper bunk and is partially handicapped accessible. There is a kitchen with refrigerator, cook top stove, microwave, toaster, coffee maker and filters, dishes, utensils, and pots and pans. In the Otoe Area ELM CABIN # 1 and ELM CABIN # 2 each offer one bedroom with one full-size bed, one futon, and one twin murphy bed and is partially handicapped accessible. There is a kitchen with refrigerator, stove with oven, microwave, toaster, coffee maker and filters, dishes, utensils, and pots and pans.

#### Compact but well-designed living areas



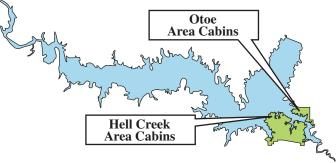
**Directions:** From I-70, exit 206/Hwy 232, travel north 6 miles to Shoreline Dr., then west on Shoreline Dr., turn left before crossing bridge and go under the bridge. Follow road to Elm cabins.

#### Foxtail Cabin #2



Elm Cabin #2





#### GPS Locations of Cabins:

Foxtail 1 & 2 N38° 55.383′ W98° 30.627′ Elm 1 & 2 N38° 55.600′ W98° 29.600′

Park Office (785) 658-2465

E-mail: Wilson SP@ksoutdoors.com

#### State Parks with Cabins

**Cedar Bluff** (785) 726-3212

PO Box 76A Ellis, KS 67637

E-mail: CedarBluffSP@ksoutdoors.com

**Cheney/ Sand Hills** (316) 542-3664

16000 NE 50th St. Cheney, KS 67025-8487

E-mail: CheneySP@ksoutdoors.com

**Clinton** (785) 842-8562

798 N 1415 Rd. Lawrence, KS 66049

E-mail: ClintonSP@ksoutdoors.com

**Crawford** (620) 362-3671

1 Lake Rd.

Farlington, KS 66734-4045

E-mail: CrawfordSP@ksoutdoors.com

Cross Timbers/Fall River (620) 637-2213

144 Highway 105 Toronto, KS 66777

E-mail: CrossTimbersSP@ksoutdoors.com

**Eisenhower** (785) 528-4102

29810 S Fairlawn Rd. Osage City, KS 66523-9046

E-mail: EisenhowerSP@ksoutdoors.com

**El Dorado** (316) 321-7180

618 NE Bluestem Rd. El Dorado, KS 67042-8643

E-mail: EldoradoSP@ksoutdoors.com

**Glen Elder** (785) 545-3345

2131 180 Rd.

Glen Elder, KS 67446

E-mail: GlenElderSP@ksoutdoors.com

**Kanopolis** (785) 546-2565

200 Horsethief Rd. Marquette, KS 67464

E-mail: KanopolisSP@ksoutdoors.com

**Lovewell** (785) 753-4971

2446 250 Rd. Webber, KS 66970

E-mail: LovewellSP@ksoutdoors.com

**Milford** (785) 238-3014

3612 State Park Rd. Milford, KS 66514

E-mail: MilfordSP@ksoutdoors.com

**Perry** (785) 246-3449

5441 West Lake Rd. Ozawkie, KS 66070-9802

E-mail: PerrySP@ksoutdoors.com

**Pomona** (785) 828-4933

22900 S Hwy. 368 Vassar, KS 66543-9162

E-mail: PomonaSP@ksoutdoors.com

**Prairie Dog** (785) 877-2953

PO Box 431 Norton, KS 67654

E-mail: PrairiedogSP@ksoutdoors.com

Scott (620) 872-2061

520 W Scott Lake Dr. Scott City, KS 67871-1075

E-mail: ScottSP@ksoutdoors.com

**Tuttle Creek** (785) 539-7941

5800-A River Pond Rd. Manhattan, KS 66502

E-mail: TuttleCreekSP@ksoutdoors.com

Webster (785) 425-6775

1210 Nine Rd.

Stockton, KS 67669-8834

E-mail: WebsterSP@ksoutdoors.com

**Wilson** (785) 658-2465

#3 State Park Rd.

Sylvan Grove, KS 67481

E-mail: WilsonSP@ksoutdoors.com

### State Fishing Lakes and Wildlife Areas with Cabins

**Atchison SFL** (785) 273-6740

PO Box 113

Lancaster, KS 66041

E-mail: Region2@ksoutdoors.com

**Kingman SFL** (316) 683-8069

2577 Pueblo Rd. Wichita, KS 67220

E-mail: Region4@ksoutdoors.com

McPherson SFL (316) 683-8069

2577 Pueblo Rd.

Wichita, KS 67220

E-mail: Region4@ksoutdoors.com

Mined Land WA (620) 431-0380

507 E 560th Ave. Pittsburg, KS 66762

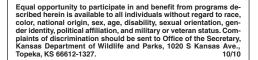
E-mail: Region5@ksoutdoors.com

Ottawa SFL (785) 628-8614

1079 N 190th Rd. Minneapolis, KS 67467

E-mail: Region1@ksoutdoors.com

For more information on Kansas state parks, fishing lakes, or wildlife areas visit our website: kdwp.state.ks.us





#### If you'd like to make a reservation, here are some things to remember:

- **1.** You may make a reservation for up to one year in advance.
- **2.** Online state park reservations must be made at least three days in advance during the April-September park season. Otherwise, you must call the park offices. During the offseason (October-March), online reservations must be made at least five days in advance.
- **3.** Online reservations for state fishing lake and wildlife area cabins must be made five days in advance year-round. Otherwise, you must call the office.
- **4.** Full payment is required at the time the reservation is made. Payments online are made with credit cards. Payments made in cash or by check or money order must be made through the offices. Damage deposits for those paying by cash, check, or money order must be submitted to the office at the time of reservation.
- **5.** A non-refundable \$12.00 reservation fee is required for each cabin at the time the reservation is made unless the cabin is reserved on the day of arrival. If the cabin is a same-day reservation, a 50-cent transaction fee is charged.
- **6.** Weekly reservation rates are determined on a seven-night basis. The eighth night is reserved at the regular reservation rate.
- 7. Monthly reservation rates are determined on a 30-night basis. The 31st night is reserved at the regular reservation rate.
- **8.** Some areas have a complete-weekend rule. This means that a person must reserve the cabin for a complete weekend. If you reserve for Friday, you must also pay for Saturday, etc. There is no refund for days on a complete weekend that are not used.
- **9.** Cancellation of the cabin reservation 30 or more days prior to arrival date results in a 100 percent refund minus the reservation fee and associated issuance fees. Cancellation 29 or less to 5 days prior to arrival results in a 100 percent refund minus one night rental fee, the reservation fee and associated issuance fees. Cancellation of the reservation rental 4 days or less prior to arrival date or after arrival date will result in all fees being forfeited or a credit for the unused portion (less one night rental and reservation fees) may be issued.
- **10.** The reservation price is the price indicated on the date of stay or the day for which the reservation is made.
- 11. Damages to the cabin upon checkout will be charged to a credit card or the Paypal account used to make the reservation. If the reservation was made by check, cash, or money order, a bill will be sent to the renter.
- **12.** Checkout time is NOON; checkin time is after 2 p.m. year-round at all KDWP cabins.

#### Wildlife & Parks Offices

#### Office of the Secretary

1020 S Kansas, Rm. 200 Topeka, KS 66612-1327 (785) 296-2281

#### **Pratt Operations Office**

512 SE 25th Ave. Pratt, KS 67124-8174 (620) 672-5911

#### **Region 1 Office**

1426 Hwy 183 Alt., PO Box 338 Hays, KS 67601-0338 (785) 628-8614

#### **Region 2 Office**

300 SW Wanamaker Topeka, KS 66608 (785) 273-6740

#### **Region 3 Office**

1001 W McArtor Rd. Dodge City, KS 67801-6024 (620) 227-8609

#### **Region 4 Office**

6232 E 29th St. North Wichita, KS 67220 (316) 683-8069

#### **Region 5 Office**

1500 W 7th St., PO Box 777 Chanute, KS 66720-0777 (620) 431-0380

#### **Emporia Research & Survey Office**

1830 Merchant, PO Box 1525 Emporia, KS 66801-1525 (620) 342-0658

#### **Kansas City District Office**

8304 Hedge Lane Terr. Shawnee, KS 66227 (913) 422-1314

# KANSAS

## K Rental A Cabins





STATEWIDE CABIN PROGRAM





Kansas Department of Wildlife & Parks